


## **Acknowledgement of Country**

We would like to acknowledge the Wiradjuri, Wamba Wamba, Perrepa Perrepa and Yorta Yorta people as the custodians of the lands and waters on which we meet today.

We pay respect to Elders past and present.






# Agenda

| Time            | Agenda item   | Time allocated | Presenter        |
|-----------------|---|----------------|------------------|
| 9:45 – 10:00    | Morning tea   | 10 mins        |                  |
| 10:00 -10:05    | Acknowledgement of Country  | 5 mins         | Brendan Blakeley |
| 10:05 – 10:10   | Welcome, introductions and housekeeping and review of previous minutes                        | 5 mins         | Brendan Blakeley |
| 10:10 – 11:10   | <ul><li>Top line feedback – Draft Route Report</li><li>Presentation</li><li>Q and A</li></ul> | 60 mins        | Joel Annett      |
| 11:10 – 11:30   | Property Acquisition process     Presentation     Q and A                                     | 20 mins        | Ben Doran        |
| 11:30- 11:35am  | Community Legacy– Focus groups  | 5 mins         | Joel Annett      |
| 11:35 – 11:55am | Q and A   | 20 Mins        | Project team     |
| 11:55 – 12:00   | Wrap up and close   | 5 Mins         | Brendan Blakeley |






# Action items

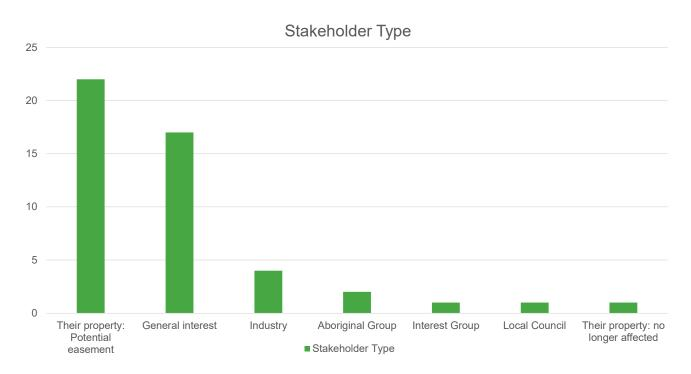
| Agenda item                                       | Description   | Person responsible | Status   |
|---|---|--------------------|--|
| 2. Route selection methodology & options overview | Renewable zones requiring 30km buffers page 38, not an exclusion zone, 30kms of the line go through the REZ zone, reword the final report to be clearer | Secretary          | In progress  |
|   | Transgrid will seek further feedback on use and status of the airfield north of   | Joel Annett        | On 13 October 2023 Council advised Transgrid of its intention to dispose of the airstrip.  |
|   | Moulamein   |                    | Transgrid also confirmed in early March the property remains for sale.   |
|   |   |                    | Transgrid has revised the preferred route in the area (for reasons not relating to the airstrip) that mean the preferred route is now around 3.5km north of the airstrip   |
|   | Request to extend the consultation period for the draft route report  | Joel Annett        | Transgrid did not extend the consultation period. Two individual requests were received to extend consultation. One at the previous CCG and the other on the final day of consultation. Transgrid advised it would still consider late submission. |
|   | Update maps moving forward to reflect changed status of Werai State Forest  | Jarryd Barton      | Completed  |
|   | Mental health third party provider to be sent out with minutes for distribution.  | Secretary          | Completed  |





### Who we heard from

- 48 written submissions
- Three town hall meetings attended by around 150 people
- 12 Community Drop-in session attended by 50 people
- Approximately 42 landowner meeting/calls
- Six briefings with government agencies and renewable developers





### **Submission Themes**

Proximity to Moulamein

Alternate connection to EnergyConnect

Ecological and heritage impacts

Socioeconomic impacts

Visual impacts

Consultation

Impacts on agriculture

Landowner compensation

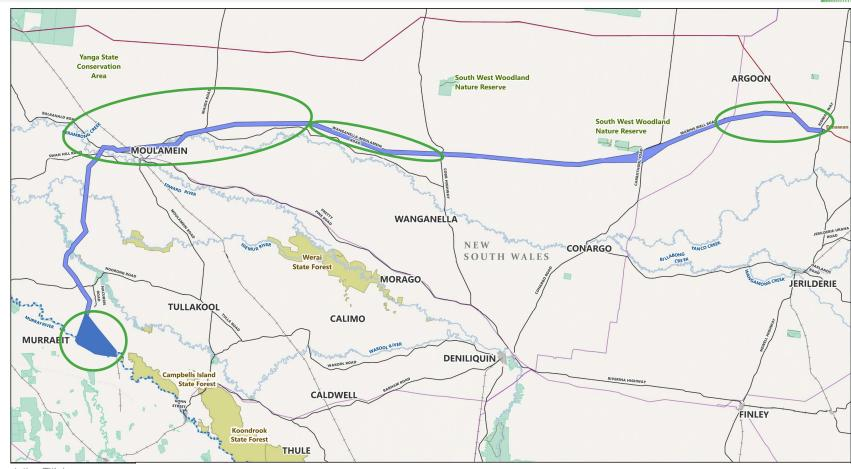


# Response to Key Themes

| Key Theme  | Response  |  |
|--|---|--|
| Proximity to Moulamein                                   | Working on a revised route that would move the line approximately 7km north of the town   |  |
| Alternate connection to EnergyConnect north of Moulamein | <ol> <li>EnergyConnect is already under construction – Reconfiguring EnergyConnect to facilitate a connection north of Moulamein will         <ol> <li>i. significantly increase the cost of both projects</li> <li>ii. significantly delay both projects risking future energy security</li> </ol> </li> <li>Introduce the need for additional 500kV substation at significant cost increase to VNI West</li> <li>Reduce route diversity introducing a network security risk through increasing single point of failure exposure (essentially putting all our eggs in one basket)</li> </ol> |  |
| Ecological and heritage impacts                          | This information has been factored into the development of the preferred route and will be further investigated throughout the development of the EIS.  |  |
| Socio-Economic impacts                                   |   |  |
| Visual Impacts   |   |  |
| Consultation   | Our consultation process included a local print and digital advertising campaign from December 2023 through to March 2024 notifying the community of the release of the Draft Route Report. Individual letters were sent to directly impacted landowners and followed up with calls if people did not respond. Direct emails were also sent to the VNI West project subscriber list. A series of community Town Hall meetings and drop-in sessions were held through February across the region, which were advertised widely and attended by approximately 190 people.                       |  |
| Landowner compensation                                   | <ol> <li>Landowners will receive two compensation packages</li> <li>One off compensation offer under the Just Terms Compensation Act that covers         <ol> <li>market value for the easement area</li> <li>Injurious affection</li> <li>disturbance</li> </ol> </li> <li>Strategic benefits payment – ongoing payment of \$10,000 per annum per linear kilometre of transmission for 20 years</li> </ol>   |  |
| Individual impacts                                       | Transgrid acknowledges that the project will have an impact on individuals and the community. The route seeks to strike an appropriate balance to minimise overall impact across individuals, the community and the environment. Individual impacts and potential mitigation will be developed further in the EIS   |  |

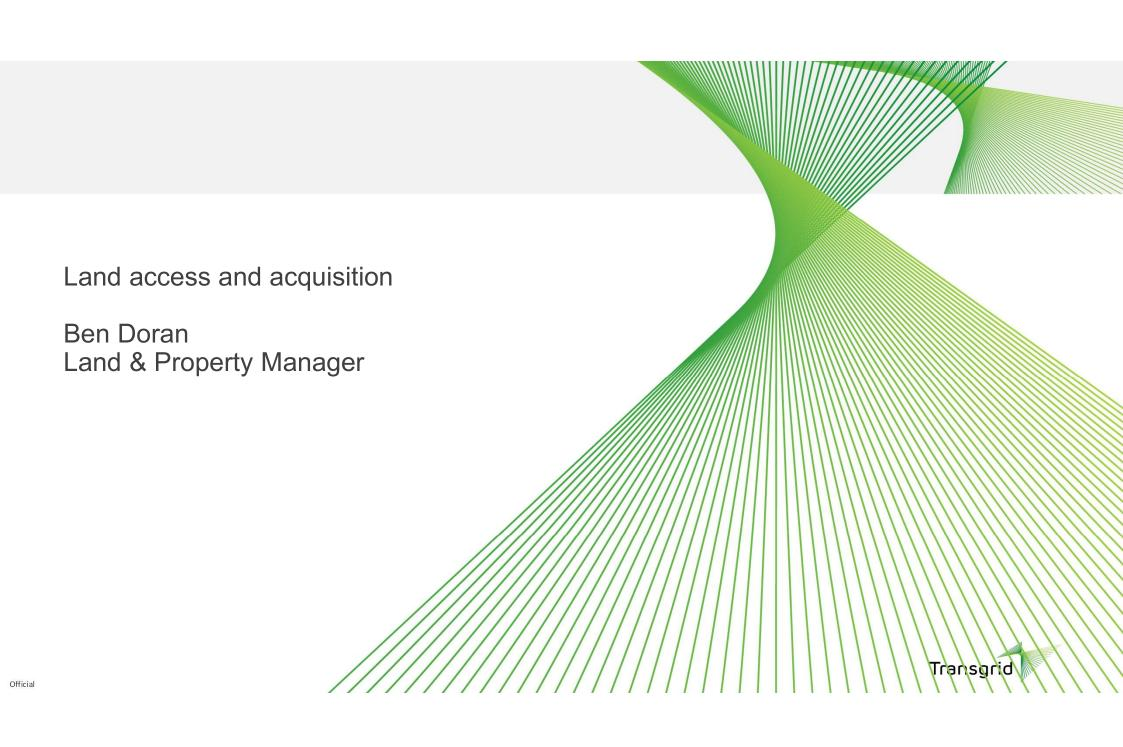
Official

## Preferred Route Refinements – From Draft to Final



10 (Presentation Title)

Transgrid



### Land access



### What can you expect?

If we require access to your property, we will contact you directly to seek your permission

We will document your entry conditions in a consent to enter form

Consent to enter forms will record the location, timing and nature of activities on your property

Landholders will have a dedicated landholder liaison team

#### Why do we need access?

- Environmental and ecological surveys
- Cultural heritage surveys
- Geotechnical investigations



## Biosecurity

Going in and out of properties has the potential to spread weeds, pests and diseases.

Transgrid is committed to taking the necessary steps to reduce potential biosecurity risks through implementation of controls.

Transgrid has a "COME CLEAN - GO CLEAN" policy regardless of whether there are specific biosecurity issues flagged.



Transgrid employee performing vehicle washdown.

# Safeguarding by:

- ✓ Following established on-farm biosecurity plans.
- ✓ Complying with Consent to Enter requirements.
- √ Thoroughly wash and/or decontaminate before entering or leaving a property away from production, sensitive areas, and not drain into waterways or cropping areas.
- ✓ Staying on designated roads, access routes and clear of high risk areas such as thick vegetation, animal manure or muddy areas.
- ✓ Undertaking hygiene procedures at worksite or a suitable location agreed to by property owner.
- ✓ Ensuring items of Plant and Heavy Vehicles have a *Plant Delivery/Onboarding Inspection* done, which will include a *Weed Hygiene Inspection Certificate*.



## Easement acquisition - Steps



Project announced and study corridor identified 2

Refine route to 200m corridor and commence valuation 3

Transgrid issues offer letters to landowners

4

Landowners seeks independent valuation



Transgrid negotiates with the landowners



Transgrid and the landowner agree on the compensation



Official

## Easement acquisition - compensation

#### **Just Terms Compensation**

- One-off payment
- Compensation is strictly assessed under the Land Acquisition (Just Terms Compensation)
   Act 1991
- Not only land value but any disruption to operations is considered
- Transgrid encourages you to obtain your own independent advice, and will pay for reasonable professional fees you incur i.e. legal, valuation etc.

#### **Option for Easement**

- Following our assessment of compensation an offer will be made with an Option to acquire an easement,
- \$20,000 Option fee is paid following agreement and signing of the Option Deed
- If the Option is exercised, 75% of the agreed compensation is paid
- Final 25% is paid following registration of the easement on title this may be after construction.







## **Easement Acquisition and Negotiation Process**



- Offer Letter formally starts the minimum 6-month genuine negotiation period required under Section 10A of the Land Acquisition (Just Terms) Compensation Act 1991.
- 70 m wide easement will be acquired within the 200 m corridor with the final easement location confirmed on completion of design assessment field surveys.
- Easement acquisition proposed to be formalised via Option for Easement Agreement.
- Landowners able to obtain their own independent professional advice, which will be reimbursed subject to <a href="Transgrid's guidelines for payment of professional fees in connection with land or easement acquisitions">Transgrid's guidelines for payment of professional fees in connection with land or easement acquisitions.</a>



## Easement Acquisition and Negotiation Process

- Transgrid aims to reach an agreement on compensation amount with the landowner.
- May involve additional meetings between the landowner, Transgrid and respective professional advisors.
- Opportunity for the landowner to provide and discuss their independent valuation assessment reports with Transgrid for negotiation purposes, and vice versa.
- Opportunity for the landowner to advise Transgrid on any particular requests/requirements for property access.





## Easement Acquisition and Negotiation Process



- Agreement formalised by the landowner and Transgrid signing the Option for Easement Agreement.
- 6-months is the legislative minimum negotiation period, however during this time Transgrid will continue to negotiate in good faith to reach a voluntary agreement on compensation with landowners.
- Transgrid is not required to continue negotiations for the full 6
  month period where landowners indicate they are not willing to
  negotiate or cannot be located after the making of reasonable
  enquiries.
- If compensation agreement looks unlikely, Transgrid may issue a Proposed Acquisition Notice (PAN) under the *Just Terms Act* to compulsory acquire the easement.



## Easement acquisition – compensation

### **Strategic Benefit Payment**


- Announced by NSW Government in 2022
- In addition to Just Terms Compensation
- Ongoing payment linked to property title for 20 years
- \$10,000 per kilometre / year indexed to CPI
- \$200,000 per kilometre overall





Community Benefits
Joel Annett, Community and
Stakeholder Manager





## Community Investment Program - Consultation

Ensure impacted communities receive benefits that adequately address social legacy expectations.

As part of VNI West Transgrid will make an investment in the local community.

CCG will play a role in guiding Transgrid on how to engage with the community to identify the opportunities.

#### Our proposed process

- 1. Focus groups Jerilderie, Wanganella, Moulamein and Barham
- 2. Three groups at each location = landowners and community and Indigenous
- 3. Outcomes report providing a summary of priority areas and community needs to inform opportunity identification in the next stage

Which community groups would you like to nominate for these focus groups?





**Meeting close** 

Thank you for your time

1800 222 537

vniw@transgrid.com.au

www.transgrid.com.au/vniw